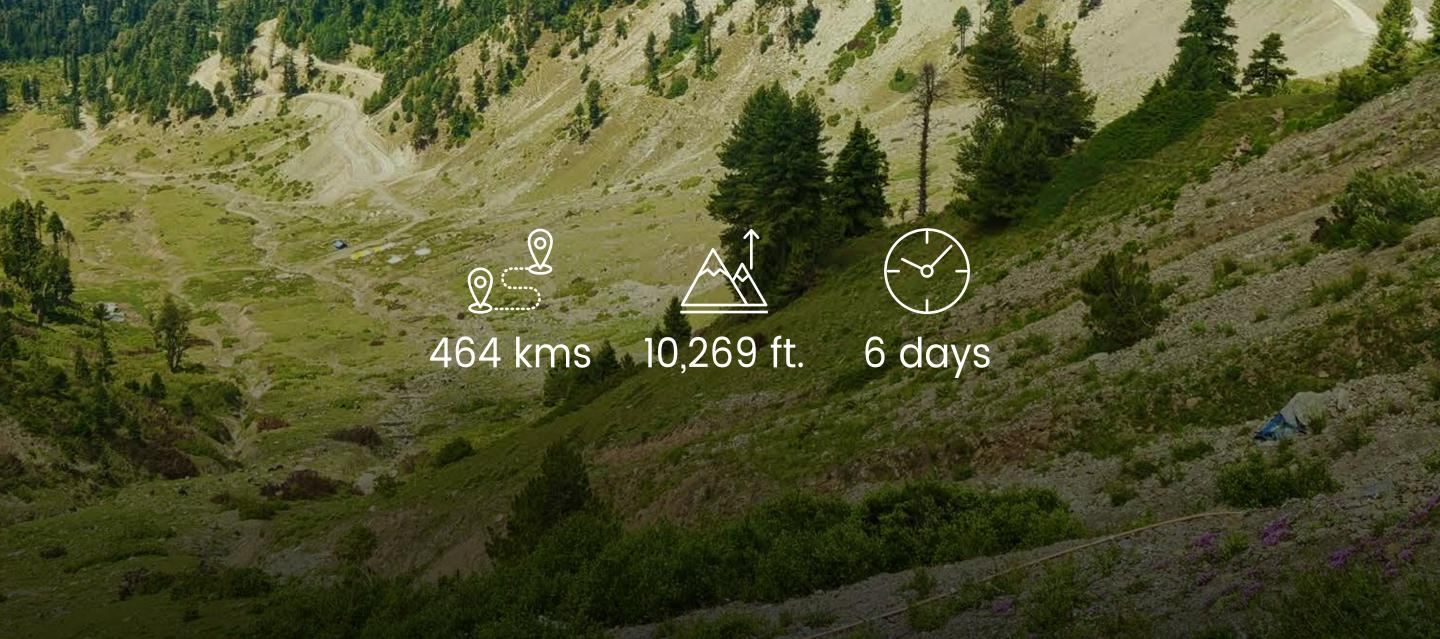


Kashmir Border Tour

Unconventional Roadtrip along the LOC






Srinagar (overnight stay)

Pick up from Srinagar airport. Overnight stay in a houseboat or in a hotel.



Kupwara

Altitude : 8,990 ft.



29

Srinagar – Kupwara – Lolab Valley – Kalaroos Caves – Kupwara (overnight stay)

We leave early morning from Srinagar to Kupwara and reach there via Khumriyal. We will explore Lolab valley on our way, an oval shaped valley which is a home of many ancient springs. The valley is covered with dense pine and fir forests. Fruit trees such as apples, cherry, peace, apricot and walnut are common in the valley.

Next we will do a short day hike to the famous Kalaroos or Satbaran caves, believed to be a temple built by the Pandavas to worship idols placed on all the seven doors. Folklore is that a narrow path from here leads to the mammoth caves that connect Kashmir valley to Russia, hence derived from the word Quila-e-Roos (Russian Fort)

Overnight stay in a home stay or government guest house.





45

(ms

Kupwara – (via) Pharkian Top – Keran Valley (overnight stay in tents)

Drive from Kupwara via Pharkian Top to Keran valley. On our way, we cross steep mountains and pristine forests inhabited by villages which provides an exciting glimpse into rural life of the HImlayan hills.

Keran Valley, Azad Kashmir, is a hidden gem with exquisite scenery. The most exciting thing is one can view Pakistan-Occupied Kashmir from here. Kishenganga river (Neelum river in Pakistan) which acts as the LOC between the two countries. The valley is flanked by lush green hills on both sides and offers some stunning views of snow capped mountains.

Overnight stay in tents along the LOC.

harkian Gali

Altitude : 9,840 ft.

Keran Valley

zabarwan ^{adventures}




3-4 Hrs

84 Kms

Keran Valley – (via) Kralpora – (via) Sadhna top – Teetwal (overnight stay)

We drive from Keeran to Teetwal via Kralpora and Sadhna Top which is located at 10,269 feet. On the banks of the tranquil flowing Kishenganga/Neelum river in the narrow valley lies the village of Teetwal. It is of high importance in the light of its geographical location of the LOC.

Overnight in a Homestay or Government guest house.



D A Y

4-5

120

Kms

Teetwal – (via) Handwara – Bangus Valley (overnight stay in tents)

We visit Bangus via Handwara. Lying within the Trans-Himalayan Area, Bangus is a unique combination of ecological area compromising of infinite grasslands, snow-capped mountains, crystal clear streams, with flora at lower altitudes and Taiga or Coniferous forest. A smaller side of the Valley known as Lokut Bangus (small Bangus) lies on the North-Eastern side of the main valley. Both the valleys comprise of green meadows inhabited by Gujjars (shepherds). This breathtaking beauty is one of Kashmir's best kept secrets.

Overnight stay in tents in Bangus valley.

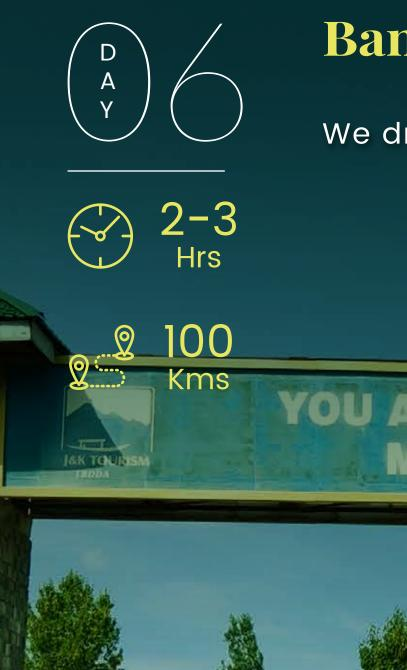
Bangus Valley

A HEARING AND A MARKEN AND A

Handwara

Altitude : 5,190 ft.

Altitude : 10,000 ft.



Bangus Valley – Srinagar

We drive back to Srinagar.

YOU ARE TAKING FASCINATING MEMORIES WITH YOU

(KUPWARA 20.0 KM'S) (SOPORE 58.0 KM'S) (SRINAGAR 108.0 KM'S)

JAK TOURISM



Srinagar



Package Inclusion

- Airport transfers
- Breakfast and dinner (Veg/Non-veg)
- Homestays/ government guest houses. Tents for two nights on triple sharing basis.
- Passes and permits
- Transport. Either Innova or Tempo Traveller depending on the size of the group.
- Back-up car with equipments and other logistics.
- Tolls and parking charges

Package Exclusion

- Lunches
- Personal toiletries
- Videography, photography or any related equipment charges
- Personal expenses
- Anything not mentioned in the itinerary specifically

Services We Offer

TREKKING

BOULDERING WORKSHOPS MOUNTAINEERING EXPEDITIONS SONDER GLAMPING RETREAT ANGLING/ FISHING TOURS OFFBEAT 4×4 ROADTRIPS 4×4 RENTAL SERVICES SCHOOL CAMPING TRIPS

DM For Queries

Call: +91-9569918727 WhatsApp/ Telegram: +91-9873035799 booking@zabarwanadventures.com